

obierno del estad

OAXACA

California Institute of Technology



Where we are?





We are located in the southeast of the Mexican United States Republic

Why an earthquake warning system in Oaxaca?

Evento	Fecha	Hora	Lat.	Long.	Prof.	Mag.	Zona
					(Km)		
1	1903/0I/14	01:47:36	15	98	33	8.3	Costa de Oaxaca
2	03/02/1911	20:41:55	18.2	96.2	80	7.3	Veracruz-Oaxaca
3	27/03/1911	00:00:00	16.77	95.9	80	7	Oaxaca
4	02/06/1916	14:00:54	17.4	94.85	100	7	Istmo de Tehuantepec
5	29/12/1917	22:50:20	15	97	33	7.1	Costa de Oaxaca
6	22/03/1928	04:18:24	15.83	96.15	0	7.7	Costa de Oaxaca
7	17/04/1928	03:25:29	17.26	96.44	115	7.7	Oaxaca
8	17/06/1928	03:20:31	16.22	97.18	50	8	Oaxaca
9	04/08/1928	18:27:17	16.37	97.8	0	7.4	Oaxaca
10	09/10/1928	03:02:05	16.37	97.8	0	7.8	Oaxaca
11	15/01/1931	01:51:45	16.13	96.8	0	8	Oaxaca
12	16/01/1931					7	Costa de Oaxaca
13	05/06/1935					7	Oaxaca
14	26/07/1937	03:47:13	18.19	96.03	85	7.2	Veracruz-Oaxaca
15	23/12/1937	13:18:37	17.1	98.07	0	7.7	Guerrero-Oaxaca
16	02/01/1938					7.2	Costa de Oaxaca
17	20/11/1942	04:05:47	16.47	94.43	100	7.2	Istmo de Tehuantepec
18	25/11/1942					7.2	Costa de Oaxaca
19	11/10/1945	10:53:02	18.32	97.65	95	7.1	Oaxaca
20	07/06/1946	04:13:20	16.5	94	100	7.1	Istmo de Tehuantepec

We get approximately 300 earthquakes every year

The last century we got 39 earthquakes bigger than 6.0°R



Why an earthquake warning system in Oaxaca?

Evento	Fecha	Hora	Lat.	Long.	Prof.	Mag.	Zona
					(Km)		
21	11/07/1946	04:46:46	17.23	94.62	70	7.1	Istmo de Tehuantepec
22	11/08/1948	04:36:19	17.75	-95.25	100	7	Oaxaca
23	14/12/1950	14:15:49	17.22	98.12	0	7.3	Guerrero-Oaxaca
24	09/07/1951					6.2	Oaxaca
25	23/08/1965	19:45:55	16.3	95.8	28	7.8	Oaxaca
26	22/08/1968	14:06:37	16.6	97.7	40	7.4	Oaxaca
27	28/08/1973	09:50:40	18.3	96.54	82	7.3	Veracruz-Oaxaca
28	29/11/1978	10:52:48	15.86	96.64	33	7.8	Costa de Oaxaca
29	22/06/1979	06:30:55	16.99	94.73	85	6.5	Istmo de Tehuantepec
30	24/04/1983	08:17:38	15.87	95.4	33	6.7	Golfo de Tehuantepec
31	13/07/1986	09:12:15	16.08	94.2	90	6	Istmo de Tehuantepec
32	15/07/1987	07:16:13	17.39	97.26	68	6	Oaxaca
33	14/09/1995	08:04:33	16.75	-98.67	21	7	Costa de Oaxaca
34	25/02/1996	03:08:13	15.83	98.25	3	6.9	Costa de Oaxaca
35	19/03/1996	17:12:39	15.49	97.55	15	6	Costa de Oaxaca
36	19/07/1997	09:19:43	16	98.23	9	6.3	Costa de Oaxaca
37	02/02/1998	21:02:01	15.65	96.43	15	6.4	Costa de Oaxaca
38	15/06/1999	14:42:04	18.13	-97.54	63	7	Huajuapam
39	30/09/1999	11:31:14	15.89	-97.07	12	7.4	Costa de Oaxaca

Who we are as Society?

- We are a half million people in Oaxaca and 100 thousand houses
- We have 200 basic schools, 10 high schools, and 5 Universities









How is our System?

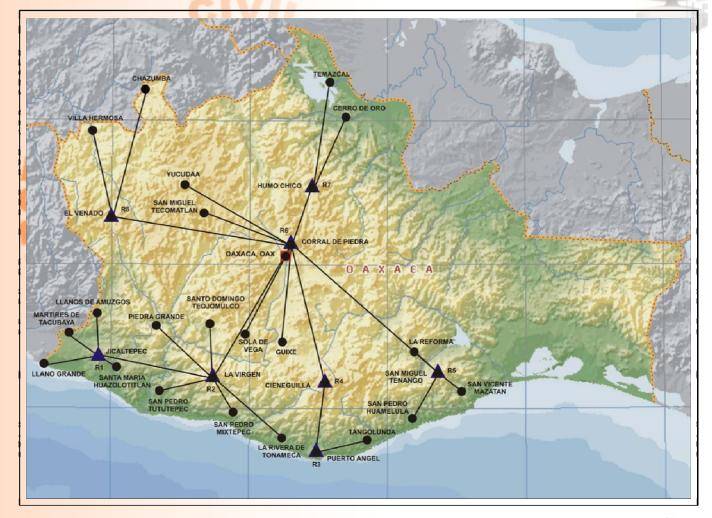
Our system has 29 sensors and 8 repeating stations

ESTACIONES SENSORAS DE CAMPO

1 TEPEXTLA, LLARO GRANDE MÁRTIRES DE TACUBAYA 2 LLANOS DE ANUZGOS STA, HARIA HBAZOLOTTTLAN SAN PEDRO TUTUTEPEC LA VIRGEN MERTEPEC, SAN PEDIO LA BIVERA DE TOMAMECA **FUERTO ANGEL 2 10 TANGOLUNGA** 11 SAN PEDRO HUAMELIILA 12 SAN PEGEEL TENANGO **13 SAN VICENTE MAZADAN 14 LA REFORMA 15 COBRAL DE PIEDRA** 16 STO, DOMINGO TEOJOMULCO 17 LOS REYES, SOLA DE VEGA 18 GUINE **19 CIENEGUILLA, SAN FELIPE 20 YUCUDAA 21 EL VENADO 22 SAN LORENZO VILLA IIERMOSA 25 SAN NIGHEL TECOMATLAN** 24 HUMO CHICO 25 CEREO DE ORO 26 PRESA TEMASCAL **27 CHAZUMBA** 28 FIEDRA GRANDE 29 OAXACA, OAXACA

ESTACIONES REPETIDORAS

RI JICALTEFEC R2 LA VIRGEN R3 FUERTO ANGEL R4 CIENTEMULLA R5 SAN NIGUEL TEMANGO R6 CORRAL DE FIEDRA R7 RUNO CHICO R8 EL VENADO





How is our System?

RELACIÓN DE USUARIOS DEL SASO

ARO. CORPORACIÓN OAXAQUEÑA DE RADIO Y TELEVISIÓN 1 2 GRUPO ORO. 3 GRUPO RPO, RADIO PUBLICIDAD DEL SURESTE DE OAXACA 4 GRUPO ORM. ORGANIZACIÓN RADIOFÓNICA DE MÉXICO -5 CORO. CORPORACIÓN RADIOFÓNICA DE OAXACA GRUPO ACIR. ASOCIACION DE CONCESIONARIOS INDEPENDIENTES DE LA RADIO 6 7 RADIO UNIVERSIDAD ARO. CORPORACIÓN OAXAQUEÑA DE RADIO Y TELEVISIÓN 8 0 EOUIPO EN BODEGA CIRES UNIDAD ESTATAL DE PROTECCIÓN CIVIL 10 UNIDAD ESTATAL DE PROTECCIÓN CIVIL INSTALADO EN ESCERE, TESTIGO 11 12 UNIDAD ESTATAL DE PROTECCIÓN CIVIL 13 CAPFCE 14 PALACIO DE GOBIERNO 15 SECRETARIA DE FINANZAS IEEPO INSTITUTO ESTATL DE EDUCACIÓN PUBLICA DE OAXACA 17 SEDUCOP UNIVERSIDAD AUTONOMA "BENITO JUAREZ" DE OAXACA 18 19 PROCURADURIA GENERAL DE JUSTICIA DEL ESTADO 20 SERVICIOS DE ADMINISTRACIÓN PLAZA DEL VALLEA.C. 21 INSTITUTO TECNOLÓGICO DE OAXACA 22 CBTIS No 26 23 CBTIS No. 123 CONTRALORIA GENERAL DEL PODER EJECUTIVO DEL ESTADO DE OAXACA 24 25 HOSPITAL GENERAL "AURELIO VALDIVIEZO" HOSPITAL DEL ISSSTE "PRESIDENTE JUAREZ" 26 27 HOSPITAL DEL IMSS 28 DIFESTATAL DE OAXACA ESCUELA SECUNDARIA TÉCNICA No. 6 29 30 ESCUELA PRIMARIA "21 DE AGOSTO" 31 ESCUELA SECUNDARIA TÉCNICA N. 1 32 CASA OFICIAL DE GOBIERNO 33 CÁMARA DE DIPUTADOS COBAO "PUEBLO NUEVO" COLEGIO DE BACHILLERES DEL EDO DE OAXACA 34 COBAO "DEL TULE" COLEGIO DE BACHILLERES DEL ESTADO DE OAXACA 35 SEPROCI SECRETARIA DE PROTECCIÓN CIUDADANA Carretera a Puerto Angel Km 9.5, Col. Sta. Ma. Coyotepe

39 receptors which are in schools, hospitals, supermarkets, commercial radio stations, congress and so fort.

Dr. Miguel Morín No. 116, Col. San Jacinto Amilpas Gómez Farías No. 113 Av. Nezahualcovotl No. 216, Col. Reforma Alcalá No. 915 Valerio Trujano No. 708. Col. Centro Jazminez No. 907 Av. Tecnológico S/N Av. Universidad S/N Anaxágoras 814, Col. Narvarte Diagonal de Margaritas No. 109 B, Col. Reforma Diagonal de Margaritas No. 109 B, Col. Reforma Diagonal de Margaritas No. 109 B. Col. Reforma Boulevard Eduardo Vasconcelos No. 298 Flores Magon y Bustamante, Z-ocalo Boulevard Eduardo Vasconcelos No. 280 Carretera Cristobal Colón Km, 5.5 Sta, Maria Ixcotel, Col. Guelaguetza Calle Dr. Leon Pardo No. 2, Col. Centro, C.P. 78000 Ex-hacienda de Aguilera s/n, Carretera San Felipe del Agua Av. Luis Echeverria s/n, la experimental San Antonio de la Cal. C.P. 71236 Av. Universidad No. 139, Ex-Hacienda de Candiani Calzada Tecnologico y Av. Victor Bravo A. No. 125, Col. Centro Calzada Porfirio Diaz s/n, Col. Centro Av. Lázaro Cárdenas No. 2018, Municipio de Sta Lucía Av. Manuel Alvarez Bravo No. 101, Col. Reforma-Calzada Porfirio Diaz No. 400, Col. Naranios Gerardo Barrera No. 417, Col. Foviste Calzada Héroes de Chapultepec No. 621, Col. Centro Calle Gral. Vicente Guerrero No. 114, Col. Miguel Alemán Boulevard Eduardo Vasconcelos No. 300, Col. Centro Boulevard Eduardo Molina Boulevard Eduardo Vasconcelos No. 621 Pipo Suárez No. 509, Col. Centro Av. Juarez No. 713, Col. Centro, C.P. 68000 Carretera Internacional Oaxaca- México S/N Camino Nacional S/N, Col. Santa María del Tule









How is our System?

One Central Station which is located at the Civil Defense office

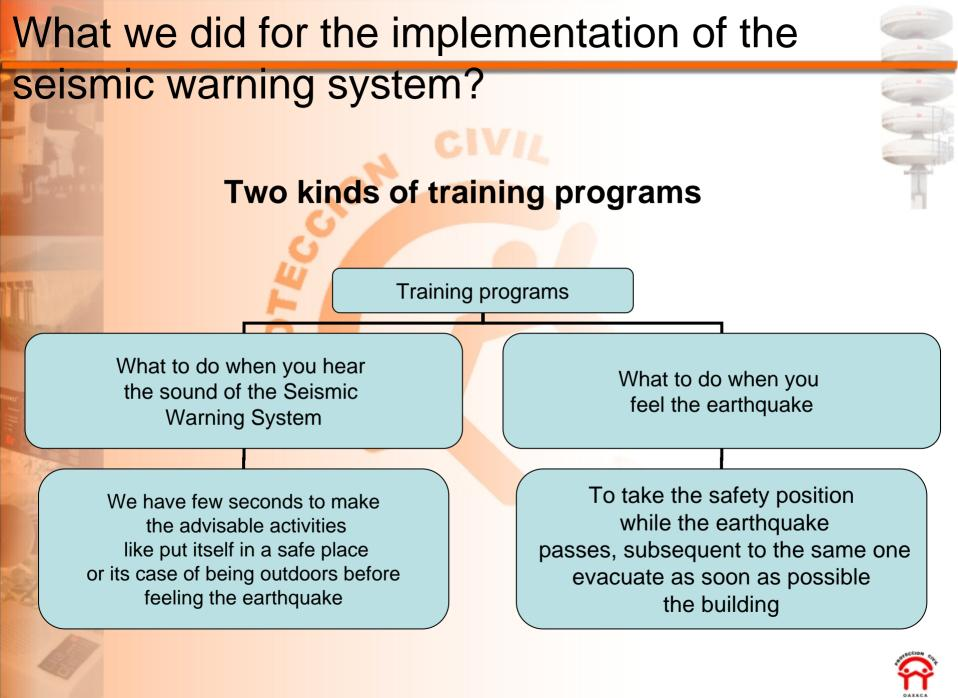


0 0



Risks Map





What we did for the implementation of the seismic warning system?

- We train all the students at the schools, employers of all kind of stores, business, banks, governmental offices
- We visit the 100 thousand houses



What we did for the implementation of the


seismic warning system?

- We improve with the "city response plan" which include:
 - Alternative hospitals in case of disaster
 - Traffic system with 60 groups of "voluntaries government employers"
 - We use each hour a radio spot in the comercial radio station for one year
 - To promote an multiplying effect (with profesors and students of medicine, architecture, and others fields) in order to attend the emergency.



What we did?

- To create a multiple effect with professors and capacitors, doctors and nurses.
- We organize tournaments about who is the best (respond) with Basic School and Kinder Garden
- Two specific programs: Children "Bolita y Rapidito" (Littleball girl and little fast boy) and for Adults "Festival Dances which name is Hall Dances"







CIVIL

- We organize the whole people in Oaxaca city after November 2003 for a "simulation"
- The results:

 The real participation was 70% of people: most of them in schools, governmental office, stores, banks, the poor participation was with the housewives.



How many times the System has been

activated?

 The seismic warning system has been activated two times:

Evento	Fecha	Hora	Lat	Long	Prof(Km)	Mag	Zona.
13	13/01/2004	15:28:56	15.9	-97.03	16	5.5	DISTRITO DE JUQUILA
117	14/06/2004	17:54:23	16.03	-97.84	10	5.8	DISTRITO DE JAMILTEPEC

What were the results? EXCELENT;

People response was good because the hour everybody was at home. The adults said that they were helped by children and they feel very proud about that. They mind both sides.



What is next?

- The installation of 10 high frequency speakers at the city of Oaxaca in order to be sure that everybody can hear the sound.
- To put more seismic warning system receptors in bussines and industries, stores
- To put more seismic warning system in houses and bipers including
- To do again the seismic simulation involving everybody



Dirección General de Protección

Civil, Oaxaca

Prol. De Xicotencatl No. 1031 Col. Eliseo Jiménez Ruiz, Oaxaca, Mexico Tel: (52 951) 1447009, 1447027 Lada sin Costo: 01 800 1707070 Email: <u>uepcoax@prodigy.net.mx</u> Página Web: www.proteccionciviloaxaca.net **Protección Civil**, ¡TAREA DE **TODOS!**